2023 Burleigh County Real Estate Tax Statement

Check here to request receipt (No receipt will be sent unless requested)

> Parcel Number: 0115-004-500 Statement Number: 7644



0115-004-500

Total tax due Less 5% discount	5,567.06 278.35						
Amount due by February 15, 2024	5,288.71						
Or pay in two installments (with no discount):							
Payment 1: Pay by March 1, 2024	2,783.53						
Payment 2: Pay by October 15, 2024	2.783.53						

MAKE CHECK PAYABLE TO:

Burleigh County Treasurer PO Box 5518 Bismarck, ND 58506-5518

Website: www.burleigh.gov

CONLIN GUNVILLE PARTNERSHIP 739 S 20TH ST WEST BILLINGS MT 59102-6463

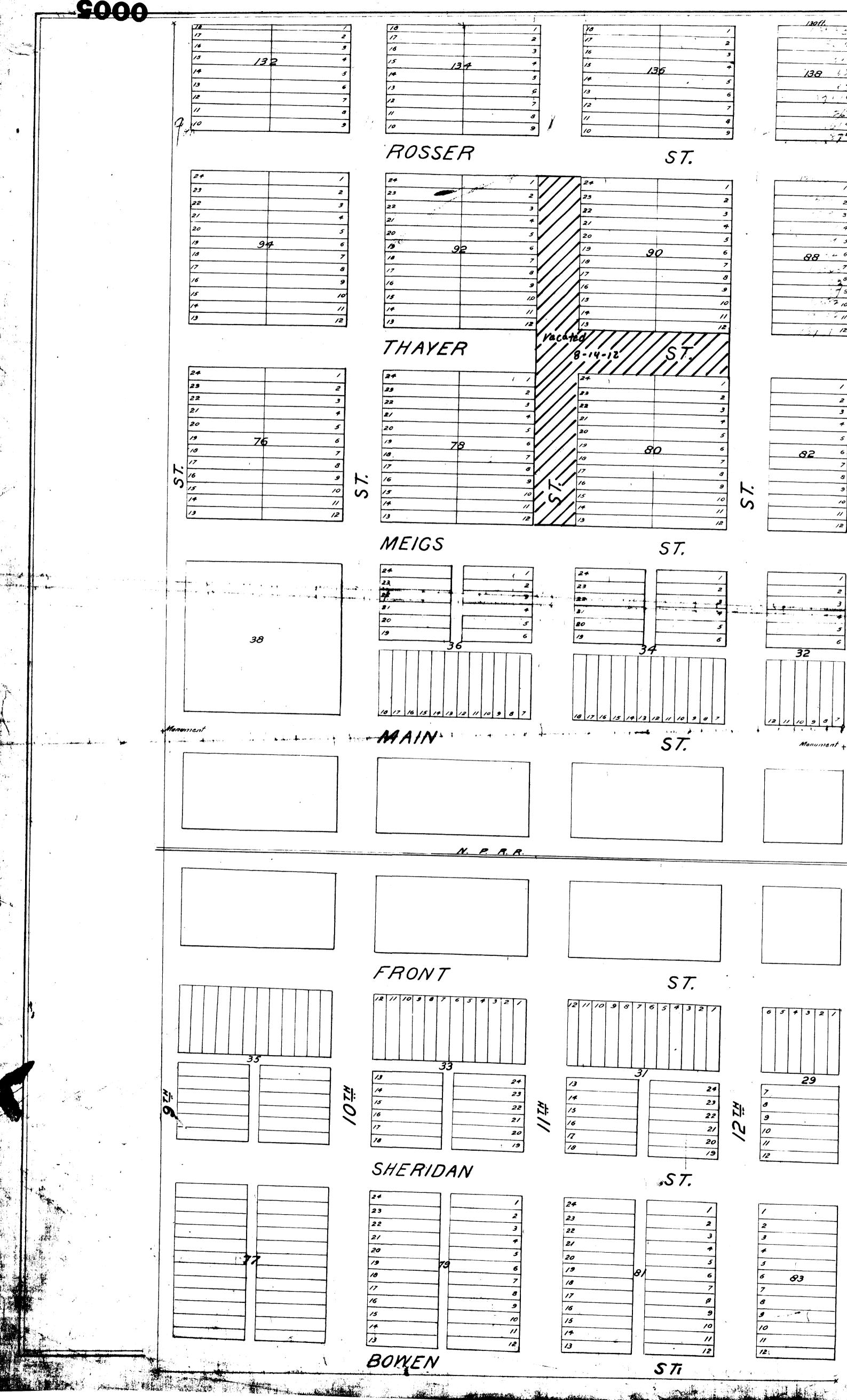
MP #

Detach and return with payment

2023 Burleigh County Real Estate Tax Statement

Parcel Number 0115-004-500	Jurisdiction 010101			2023 TAX	BREAKDOWN	
Owner CONLIN GUNVILLE PARTNERSHIP	Physical Location 1202 E FRONT AVE		Net cons	solidated tax ecial Assessments	5,567.06 0.00	
	BISMARCK, ND			Total tax	due due	5,567.06
Legal Description Addition Name: CITY LANDS 138-80 BLK:4					6 discount, d by February 15, 2024	278.35
CITY LANDS 138-80 Block: 4 TRACT B OF WILLIAMS SURVEY IN SECTION 4 & 3			Amount	t due by February 15, 2024	5,288.71	
Legislative tax relief				Or pay in t	wo installments (with no discount):	
(3-year comparison)	2021	2022	2023	Payment	t 1: Pay by March 1, 2024	2,783.53
Legislative tax relief	2,727.58	2,853.91	2,976.10	Payment	t 2: Pay by October 15, 2024	2,783.53
Tax distribution (3-year comparison):	2021	2022	2023			
True and Full Value	394,300	414,000	428,400			
Taxable Value	19,715	20,700	21,420			
Less: Homestead credit	0	0	0			
Disabled Veterans credit	0	0	0			
Net Taxable Value	19,715	20,700	21,420			
Total mill levy	254.140	254.150	259.900			
Taxes By District (in dollars):						
City	1,532.84	1,612.13	1,668.82			
County	678.19	709.16	881.86	*See Important Information On Back*		
Park	666.36	700.08	698.94	Please keep this portion for your records.		
School (after State Reduction)	2,113.26	2,218.84	2,296.02	No recei	pt will be sent unless requested.	
State	19.72	20.70	21.42			
Consolidated tax	5,010.37	5,260.91	5,567.06	Office:	ISTANCE CONTACT: Burleigh County Treasurer	
Net effective tax rate	1.27%	1.27%	1.30%		221 N 5th Street Bismarck, ND 58501	
				Phone:	701.222.6694	

Statement No: 7644





E. 1/2 OF THE N.E. 1/4 S. 4, T. 138, R. 80.

Know all men by these presents that I, Erastus A. Williams, the undersigned owner and proprietor of the following described real estate, situate in the county of Burleigh and Territory of Dakota and described as follows, to wit: The East half of the North East fourth of section four Township one hundred and thirty eight Range eighty, have caused the same to be surveyed into lots, blocks, streets and Alleys and have laid out and platted the same as Williams survey of the East 12 of the N.E. 1/4 of S. 4 T. 138 R. BOW. as shown by the plut to which this is allached. The streets, Alleys blocks and lots of said survey are in all weys as set forth and described in the cartificate of William Thompson surveyor hereunto attached. In testimony whereof there hereunto subscribed my name the 1st day of August 1222.

Territory of Dukota

County of Burleigh 5 Be it remembered that on this first day of August A.D. 1877 personally appeared before me Erastus A. Williams to me well known to be the person who executed the annexed Plat and the certificate thereon and ad manuled ged the same to trave been executed by him to the end that the same might be recorded as provided by law

I certify that the foregoing is a Plat of a survey of Williams Survey of the east half of the North East quarter of section 4 Township 138 Range 80 W. into Streets, Alleys, Blocks and lots named and numbered as therein designated. Its Streets are sofeet broad excepting 9th and Bowen, and those running east and west are extensions of the streets in the City of Bismarck, D.T. Alleys are zofeet broad Whole Blocks are soofeet square, fractional ones are of the sizes indicated thereon. Lots in whole Blocks without Alleys are 25 by 150 feet, all others are as indicated. Block 38 is not divided, Streets running North and south are N. 30' E. as compared with the Section lines, and are atright angles with those running east and west. This survey is separated from Bismarck by a line running through 9th. Street in the center of which where it crosses the center of Main Street a stone Monument is marked and planted under ground, A similar monument is planted at the junction of the center of Main Street with the cast line of said Plat.

Office Register of Deeds

County of Burleigh I hereby certify the within and foregoing Plut was filed in this office for record on the 1st day of August and Territory of Dakota 1877 at 2 o'clock P.M. and was duly recorded in Book of Town Plats page


I hereby certify that this plat is a true and literal exemplification of the plat of survey to which it porports to relate now on file in the Register of Deeds Office, Bismarck, N.D.


Sworn and subscribed to before me this day of


Checked and corrected Feb. 19, 1915.

Anticianon County Surveyor.

a called a sure a s







LE ME BOAT

